

Steamboat Fire Station - Programming STEAMBOAT FIRE RESCUE -SITE PLAN - DIAGRAM

Attachment 1

PROJECT NO: ISSUE DATE:	06.21.2022	
SCALE:	1" = 20'-0"	
I	© 2022 DAVIS PARTN	ERSHIP. P.C.

Table 300-1. Permitted Use Matrix - Principal Uses (continued)

Wholesale, Storage, Warehou Outdoor Storage Yard ⁸		60-00 50-							Zon	e Dist	ricts									T	ND Tr	ansec	ts	
Specific Use	Required Parking 12 (spaces)	OR	RE	RN	RO	RR	МН	MF	G-1	G-2	со	СҮ	CK- 1	CK- 2	CN	сс	cs		T2- NE	T3- NG1	T3- NG2	T4- NC	T5- TC	s
Industrial Use Classification (con	ntinued)			50 93		2.9	82 O			-0 0	3 93					S		e 98		2. · ·	. 0.			-
Wholesale, Storage, Warehouse,	and Distribution																							
Outdoor Storage Yard ⁸	2 per 3 employees	1111														С	С	L-P					-	Ŀ
Self-Service Storage Facility, Outdoor ⁸	5+(1 per 20 units >100)															с	с	L-P						Ŀ
Colf Comico Storado Facility	5+(1 per 20 units >100)																							
Self-Service Storage Facility, Indoor ⁸ Vehicle Towing Service and Storage Yard ⁸ Warehouse ⁸ Wholesale Facility ⁸	G-2 n/a									С						С	С	С						0
	2 per 3 employees																с	L-P						
Warehouse ⁸	1 per 800 sf																С	R						F
Wholesale Facility ⁸	1 per 700 sf																С	R					1	
Work/Live, Industrial	2+(1 per 900 sf of work area)																	L-P				R	R	
Civic, Public, and Institutional Us	e Classification																							
Assembly																								
Amenity Space/Structure		R	С	С		R	R	R	R	R	С	С	С	С	С	С				R	R	R	R	F
Amenity Space/Structure Religious Assembly 1 per 4 seats			С	С	C	C	С	С			С	С	R	R	R	С	С			С	R	R	R	
Community/Public Services			24) / /							50 2				(A. 19)						~~~~~>	2: 03			-754
Child Care Center, Large	1 per employee+1 per 6 children	C	C	С	C	С		С	С	С	С	С	С	С	С	С	С			С	C	L	Ĺ	ļ
Child Care Center, Small	1 per employee+1 per 6 children	С	С	Lø	L	L	Ľ	L	С		С	L		L	L	L	С		L	Ę	L	L	L	1
Community Center	1 per 300 sf	C			C	С				С	С	С	С	С	С	С	С			С	R	R	R	F
Hospital	1 per 2 beds+parking for medical offices															С	с					с	с	
Institutional		С	с			С					С					С	С	С				С	С	0
Public Safety Facility	1 per 300 sf 🞈	С	С	С	С	С	С	С	С		С	С		·		С	С	С		· · · · · · · ·	С	С	С	(

Proposed Fire Station: LVL 1 = 12,317 sf LVL 2 = 5,990 sf Total = 18,307 sf

1 parking space per 300 sf 18,307/300 = **61 Required Parking Spaces**

17 Spaces provided per Fire's request.







Steamboat Fire Station - Programming **STEAMBOAT FIRE RESCUE -**Parking Requirements

PROJECT NO:	22104.00	
ISSUE DATE:	06.21.2022	
SCALE:	1" = 20'-0"	
		© 2022 DAVIS PARTNERSHIP, P.C.









LVL 1 = 12,317 SF LVL 2 = 5,990 SF TOTAL = 18,307

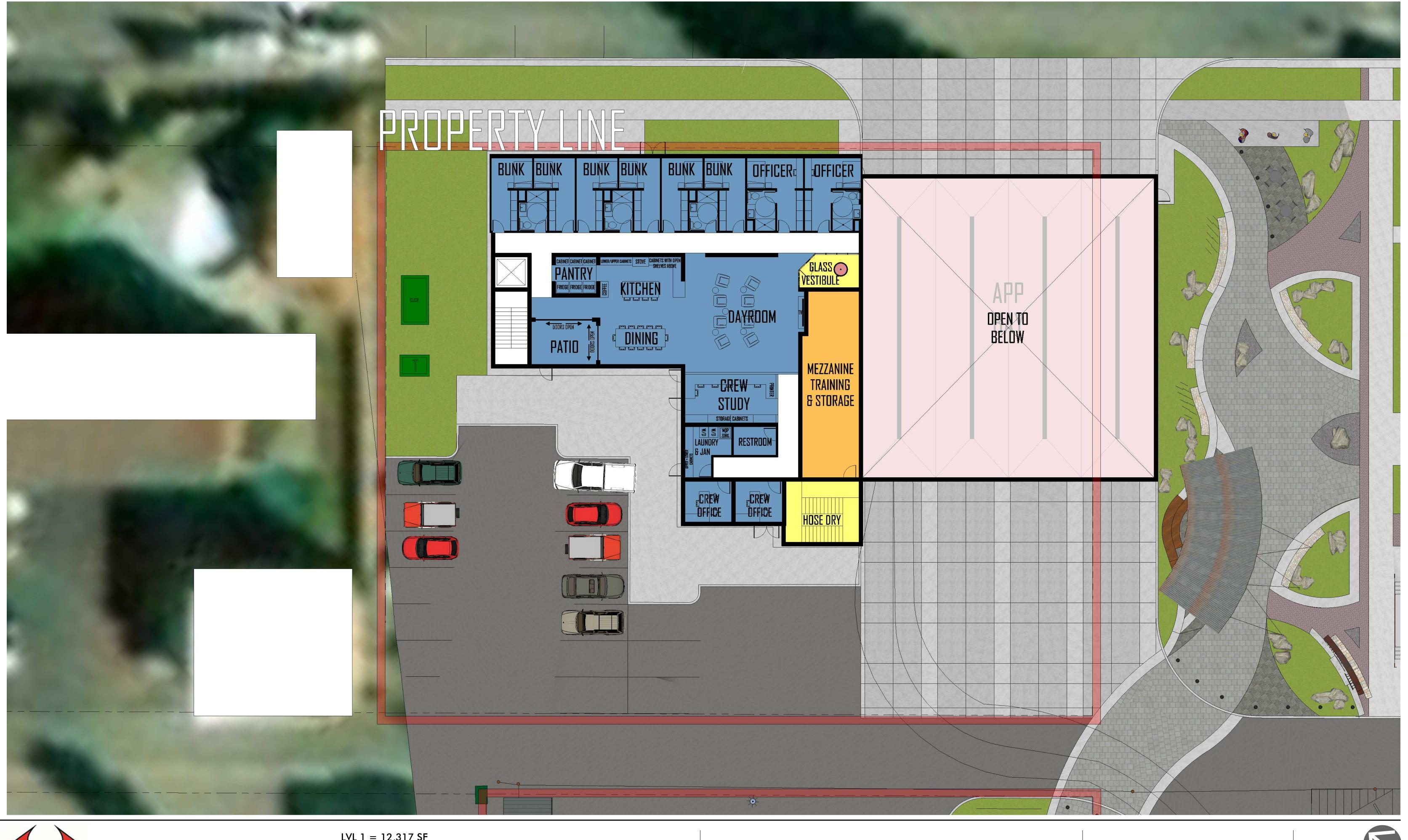
Steamboat Fire Station - Programming

STEAMBOAT FIRE RESCUE - LEVEL 1

PROJECT NO: **ISSUE DATE**: SCALE:

22104.00 07.06.2022 1" = 10'-0"









LVL 1 = 12,317 SF LVL 2 = 5,990 SF TOTAL = 18,307

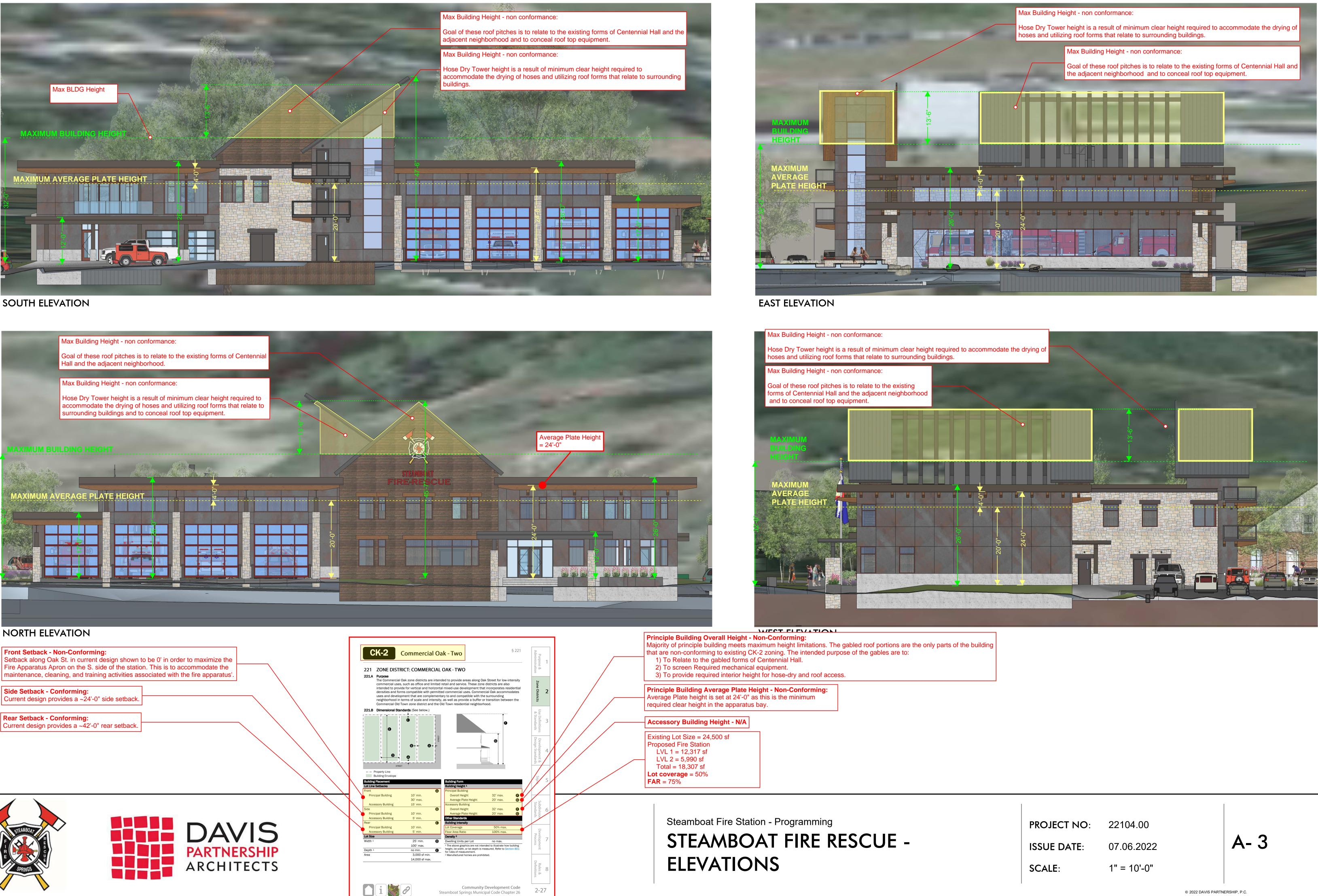
Steamboat Fire Station - Programming

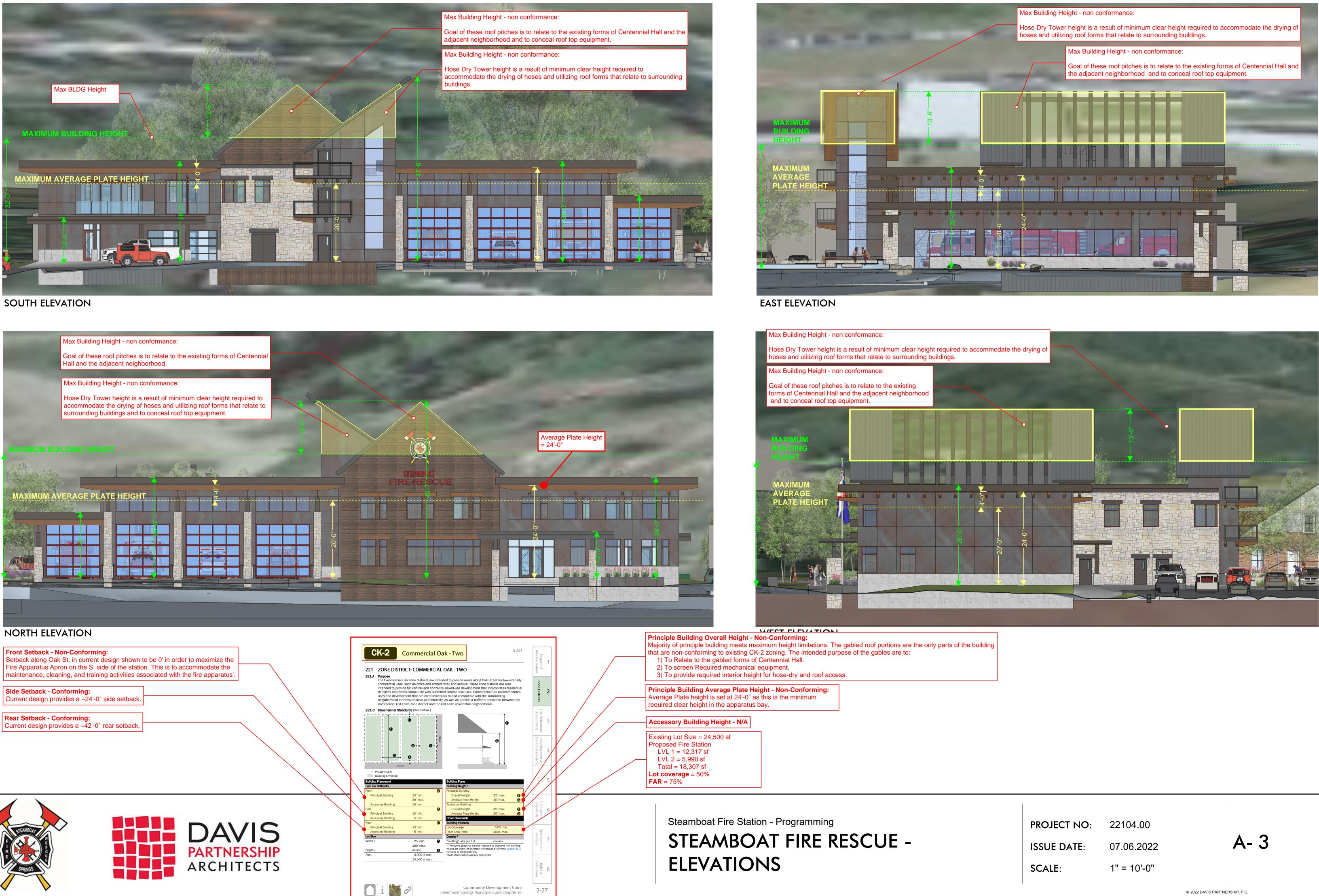
STEAMBOAT FIRE RESCUE - LEVEL 2

PROJECT NO: **ISSUE DATE**: SCALE:


22104.00 07.06.2022 1" = 10'-0"







Rear Setback - Conforming:







PROJECT NO:	22104.00	
ISSUE DATE:	07.06.2022	A- 3
SCALE:	1" = 10'-0"	
	© 2022 DAVIS PA	RTNERSHIP, P.C.



CIVIC SPACE - EYE LEVEL



CIVIC SPACE - OVERVIEW





OAK STREET APPROACH



OAK STREET APPROACH

Steamboat Fire Station - Programming **STEAMBOAT FIRE RESCUE - VIEWS**

ISSUE DATE: SCALE:

PROJECT NO: 22104.00 07.06.2022 NA





OVERALL BIRD'S EYE VIEW



VIEW FROM NEW CITY HALL





PERSPECTIVE FROM LINCOLN



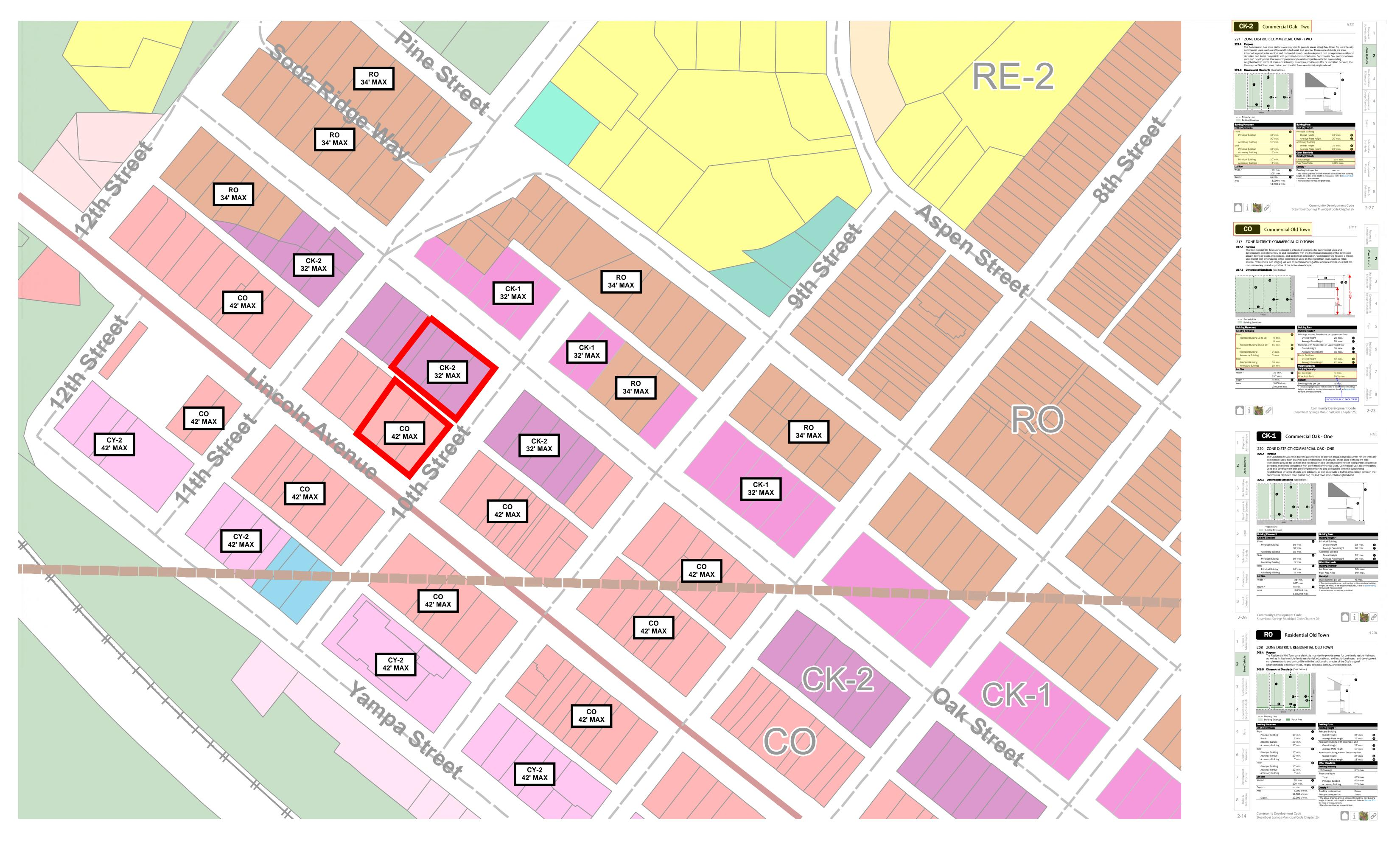
CIVIC SPACE VIEW FROM 10TH AVE.

Steamboat Fire Station - Programming **STEAMBOAT FIRE RESCUE - VIEWS**

PROJECT NO: ISSUE DATE: SCALE:

22104.00 07.06.2022 NA









Steamboat Fire Station - Programming **STEAMBOAT FIRE RESCUE -**

ZONING & MAX BUILIDNG HEIGHTS MAP



ISSUE DATE: SCALE:

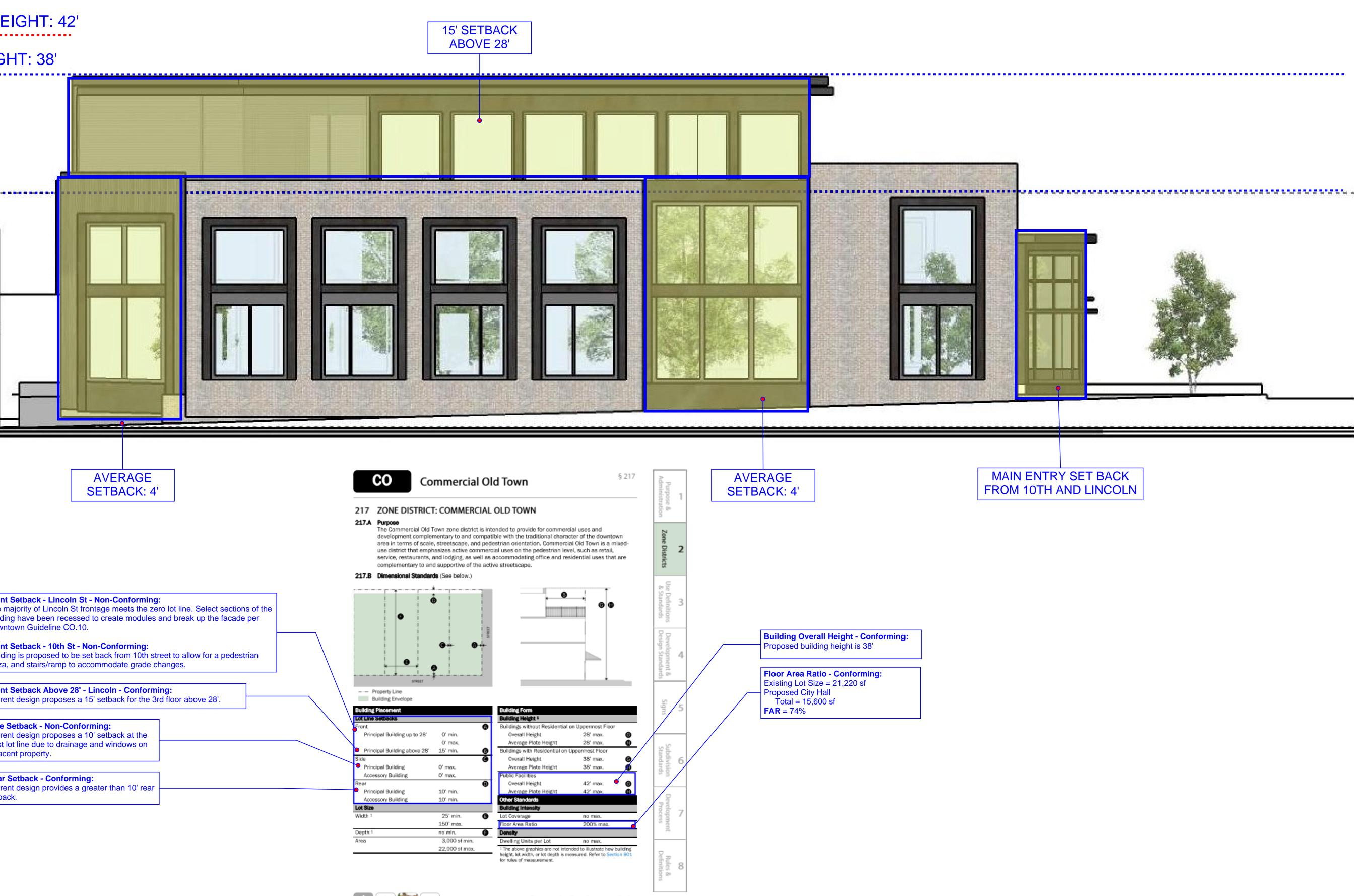
PROJECT NO:

06.21.2022 NOT TO SCALE

22104.00







2-23



STEAMBOAT SPRINGS CITY HALL PUD ANALYSIS

Steamboat Springs Municipal Code Chapter 26



ANDERSON HALLAS ARCHITECTS

,	00	7	6	С	4	ω	2	<u> </u>
>	Rules & Definitions	Development Process	Subdivision Standards	Signs	Development & Design Standards	Use Definitions & Standards	Zone Districts	Purpose & Administration

• Imal

ω-0

Table 300-1. Permitted Use Matrix - Principal Uses (continued)

Jse Category									Zon	e Dist	ricts									T	ND Tra	ansec	ts	
Specific Use	Required Parking ¹² (spaces)	OR	RE	RN	RO	RR	мн	MF	G-1	G-2	со	CY	CK- 1	CK- 2	CN	сс	cs	I	T2- NE	T3- NG1	T3- NG2	T4- NC	T5- TC	ş
Commercial Use Classification ((continued)	1			1	1		1		1			1			1	1		1	1				
odging																								
Bed and Breakfast	1 per guestroom		С	С	С				С			L	L	L	L				L	L	L			Γ
Hostel	1 per 4 beds					L			L	С	С	L	С	L	L							С	L	T
Hotel	1 per guestroom																							Ī
	RR-1 Underground parking: 0.75 per guestroom					с			с	R	с	с		С	С	С	С					с	R	
	RR-2, G Underground parking: 0.5 per guestroom																							
Vacation Home Rental	2		L-P	L-P	L-P	R		L-P	R			L-P	L-P	L-P	L-P	L-P			L-P	L-P	L-P	L-P		Ī
Vacation Rental	1 bds: 1.5 per du 2-3 bds: 2 per du >3 bds: 2+(1 per bedroom>3) per du																							
	CO, CY, CK, CN <2,000 sf: 1.5 per du 2,000-3,000 sf: 2 per du >3,000 sf: 2.5 per du			R	R	R		R	R	R	R	R	R	R	R	R	R			R	R	R	R	
	RR-1 Above-ground parking: 1 per du Underground parking: 0.75 per du																							
16000 =18	RR-2, G Above-ground parking: 1 per du Underground parking: 0.5 per du																							
lobile Vending	n/a	L	L	L	L	L	L	L	С	С	С	С	С	С	С	С	С	L	L	L	L	L	L	
Office																								
	1 per 300 sf																							T
Office, General	G-2, CO, CY, CK, CN 1 per 900 sf								С	L	L	R	R	R	R	R	R	С				R	R	
bile Vending ice	1 per 200 sf																							Ī
Office, Medical/Dental	G-2, CO, CY, CK, CN 1 per 900 sf								С	С	L	L	R	R	R	R	R					R	R	